DWG NO.	DRAWING	REV	DATE AND TIME
A000	COVER PAGE	05	3/04/2024 11:03 AM
A101a	LOCATION PLAN 1	06	3/04/2024 11:03 AM
A103	EXISTING CONDITIONS	03	3/04/2024 11:03 AM
A104	EXISTING SITE PLAN	03	3/04/2024 11:03 AM
A105	PROPOSED SITE PLAN	07	3/04/2024 11:03 AM
A106	PROPOSED SITE PLAN: EXISTING CROSSINGS	03	3/04/2024 11:03 AM
A201	EXISTING / DEMOLITION GROUND FLOOR	03	3/04/2024 11:03 AM
A202	GROUND FLOOR PLAN 1:200	03	3/04/2024 11:03 AM
A203	GROUND FLOOR PLAN 1:100	07	3/04/2024 11:03 AM
A205	ROOF PLAN	05	3/04/2024 11:03 AM
A206	PROPOSED CAR PARKING PLAN 1	04	3/04/2024 11:03 AM
A301	ELEVATIONS	05	3/04/2024 11:03 AM
A302	ELEVATIONS	05	3/04/2024 11:03 AM
A303	SECTION 1	04	3/04/2024 11:03 AM
A701	PERSPECTIVE VIEW	05	3/04/2024 11:03 AM
A702	PERSPECTIVE VIEW	05	3/04/2024 11:03 AM
A703	PERSPECTIVE VIEW	05	3/04/2024 11:03 AM
A704	PERSPECTIVE VIEW	05	3/04/2024 11:03 AM
A705	PERSPECTIVE VIEW	05	3/04/2024 11:03 AM
A706	CAR PARKING PERSPECTIVE 1	04	3/04/2024 11:03 AM



								STA	NDARD ABBREVIATIONS
AIR/C:	AIR-CONDITIONING UNIT	DRW:	DRAWER	HBL:	HIGH-BAY LIGHT	OV:	OVEN	TLE:	TILE
ACP:	ALUMINIUM COMPOSITE PANEL:	DW:	DISHWASHER	HC:	HOSE COCK	PB:	PLASTERBOARD	TR:	TOWEL RAIL
	(ALUCOBOND 'PLUS' OR 'A2' ONLY)	DY:	DRYER	HDY:	HAND DRYER	PC:	POLYCARBONATE SHEET	TRH:	TOILET ROLL HOLDER
AG:	AWNING GLASS	EML:	EMERGENCY LIGHT	HG:	HINGED GLASS	P/D:	PHONE / DATA OUTLET	TUB:	LAUNDRY TROUGH / TUB
B:	BENCH	EX:	EXISTING	HK:	COAT HOOK	PL:	PENDENT LIGHT	TV:	TELEVISION OUTLET
BH:	BULKHEAD	EQ:	EQUAL	HL:	COMBINATION HEAT / LIGHT / FAN	PLY:	PLYWOOD SHEET	U/B:	UNDER BENCH
BL:	BLOCKWORK	F/FRZ:	FRIDGE / FREEZER	HR:	HANDRAIL / GRAB-RAIL	PTD:	PAPER TOWEL DISPENSER	URL:	URINAL
BOL:	BOLLARD	FAN:	EXTRACTION / EXHAUST FAN	HTR:	HEATER	PTY:	PANTRY	VB:	VANITY BASIN
BPZ:	BUILDING PROTECTION ZONE	FBL:	FIRE BLANKET	HWC:	HOT WATER CYLINDER	PV:	PHOTOVOLTAIC PANELS (SOLAR)	VP:	VENT PIPE
BR:	BRICKWORK	FC:	FIBRE CEMENT SHEET	IO:	INSPECTION OPENING	RC:	RIDGE CAPPING (FLASHING)	VSS:	VERTICAL SEWER STACK
BTH:	BATH	FE:	FIRE EXTINGUISHER	JU:	JOINERY UNIT	RHD:	RANGE-HOOD	VYL:	VINYL
CF:	CEILING FAN	FFL:	FINISHED FLOOR LEVEL	KB:	KICKBOARD	RL:	RELATIVE LEVEL	W:	WINDOW
CK:	COOK-TOP / COOKER	FG:	FIXED GLASS	LAM:	LAMINATE	RV:	ROOF VENT	WC:	TOILET
CJ:	CONTROL JOINT	FH:	FIRE HYDRANT	LG:	LOUVERED GLASS	RM:	ROOM	WIR:	WALK IN ROBE
CL:	CEILING LEVEL	FHR:	FIRE HOSE REEL	LT:	LIGHT (SURFACE MOUNTED)	SD:	SMOKE DETECTOR	WDH:	WOOD-HEATER / FIRE
CM:	COFFEE MACHINE	FL:	FLASHING	MH:	MANHOLE	SF:	SOFT-FALL RUBBER	WL:	WALL LIGHT
COL:	COLUMN	FMBZ:	FUEL MODIFIED BUFFER ZONE	MRS:	METAL ROOF SHEETING	SH:	SHED / OUTBUILDING	WM:	WASHING MACHINE
CON:	EXPOSED CONCRETE	FPB:	FIRE RESISTANT PLASTERBOARD	MSB:	MAIN SWITCH BOARD	SHF:	SHELF (A/ ADJUSTABLE) (F/FIXED)	WP:	WEATHERPROOF POWER OUTLET
	(P: POLISHED)	FRZ:	FREEZER	MW:	MICROWAVE OVEN	SHR:	SHOWER	WPB:	WATER RESISTANT PLASTERBOARD
CPT:	CARPET	FT:	FLURO TUBE LIGHT	MWS:	METAL WALL SHEETING	SK:	SINK	WT:	WALL TYPE
CUPB:	CUPBOARD	FW:	FLOOR WASTE	NGL:	NATURAL GROUND LINE	SKT:	SKIRTING	WHT:	WATER HARVESTING TANK
D:	DOOR / AND OR / DETAIL	G:	GATE	O/A:	OVER ALL	SL:	SLIDING GLASS	1F:	1ST FLOOR
DB:	DISTRIBUTION BOARD	GF:	GROUND FLOOR	O/B:	OVER BENCH	SPL:	SPOT LIGHT		
DL:	DOWNLIGHT (RECESSED)	GPO:	GENERAL POWER OUTLET	O/H:	OVERHEAD (STORAGE)	SS:	STAINLESS STEEL		
DP:	DOWNPIPE	GR:	GRAB RAIL	ORG:	OVERFLOW RELIEF GULLY	TBR:	TIMBER		

NCC BUILDING CLASSIFICATION(S):

CLASS 5 (OFFICE)

BAL ASSESSMENT:

(AS3959-2018)

EX. FLOOR AREA: 525.2m²
NEW GROUND FLOOR: 59.4m²
TOTAL AREA: 584.6m²

EX PAVING: 129m<sup>2</sup> NEW PAVING: 11m<sup>2</sup>

PLANNING ZONE: 12. VILLAGE

LAND TITLE REF:

250577/1 AND 10924/1

PROPERTY ID: 6430538

SOIL CLASSIFICATION: CLASS M (AS2870-2011)

WIND CLASSIFICATION: N2

(AS4055-2012)

CLIMATE ZONE: (NCC 2019)

ALPINE AREA: (NCC 2019)

CORROSION ENV: C3 MEDIUM (AS4312-2008)

N/A

DRAWINGS TO BE READ IN
CONJUNCTION WITH ANY WRITTEN
SPECIFICATIONS AND ANY
ASSOCIATED DOCUMENTATION
PREPARED BY SUB-CONSULTANTS

BOUNDARY INFORMATION AND CONTOURS HAVE BEEN SOURCED FROM THE LIST AND ELVIS FOUNDATION SPATIAL DATA AND IS APPROXIMATE.

WRITTEN DIMENSIONS TAKE PRECEDENCE OVER SCALED DIMENSIONS

DIMENSIONS IN MILLIMETRES UNLESS NOTED OTHERWISE

DOCUMENTATION IS SUBJECT TO STATUTORY APPROVALS

THIS DESIGN IS INTENDED TO BE BUILT ONLY ONCE AND ONLY ON THE SITE THAT THE DESIGN WAS PREPARED FOR

#### **IMPORTANT**

WORKS ARE TO BE IN ACCORDANCE WITH THE APPLICABLE AUSTRALIAN STANDARDS, CONSTRUCTION CODES (NCC) & REQUIREMENTS OF ANY RELEVANT LOCAL AUTHORITIES

NORTH

CBM Sustainable Design

LTN: 51 York Street, PO Box 1971, Launceston TAS 7250 HBT: 1 Kyeema Place, Cambridge TAS 7170 VIC: Level 14, 390 St Kilda Road, Melbourne VIC 3004 NSW: Impact Centre, 19 Chetwynd Road, Erina NSW 2250

P: +613 6332 6988 E: info@cbmgroup.com.au A: CC1113Z

#### FIAAI CENTRE EXPANSION

16 WEST STREET LADY BARRON TAS 7255 FLINDERS ISLAND ABORIGINAL ASSOCIATION INC.

| REV | AMENDMENT | DATE | ISSUED BY: dstanford | dsta

(CT 250577/1)

#### COVER PAGE

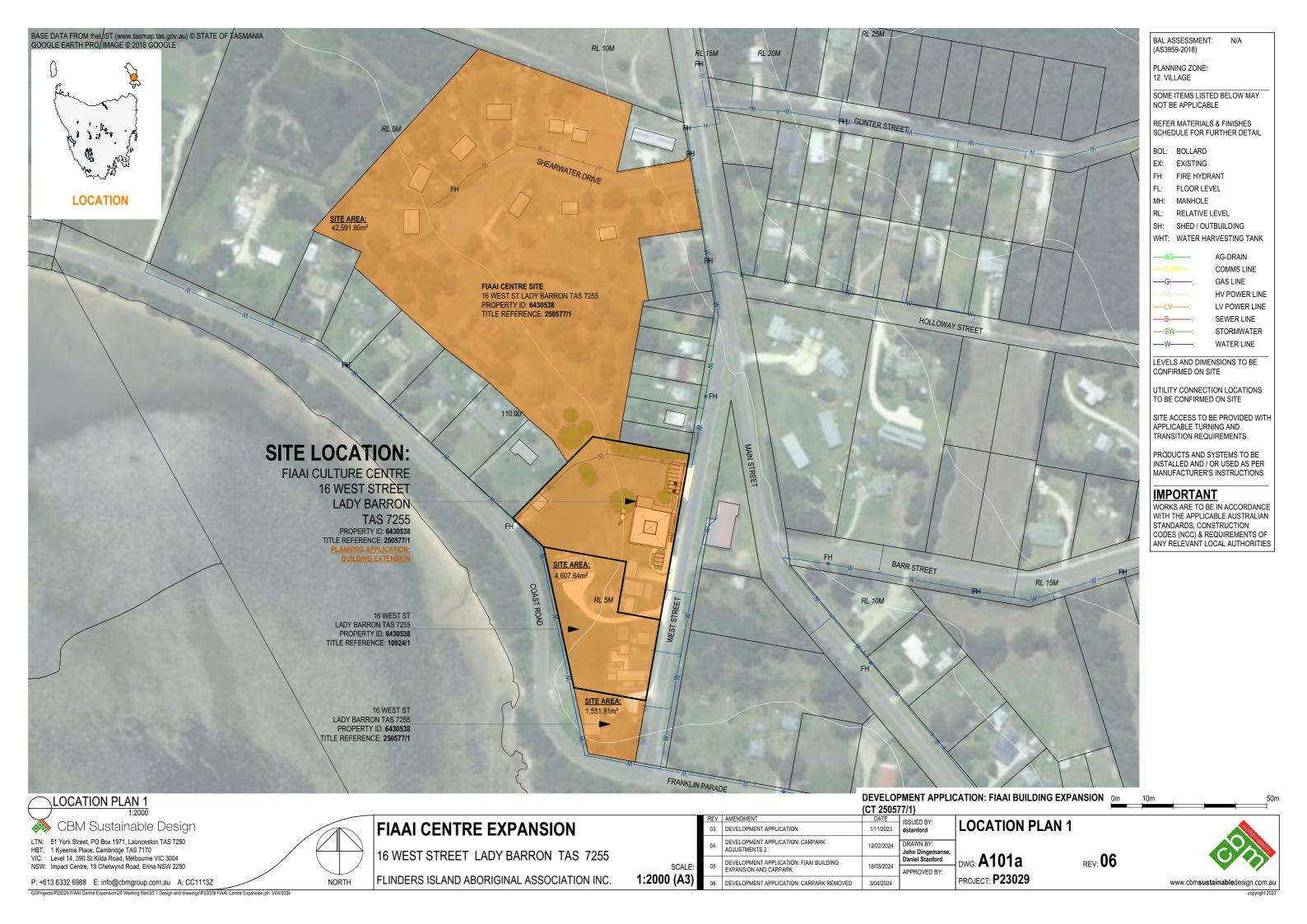
DWG: **A000** PROJECT: **P23029** 

**DEVELOPMENT APPLICATION: FIAAI BUILDING EXPANSION** 

REV: **05** 



www.cbmsustainabledesign.com.au



## **EXISTING FACILITY**









PHOTO 2



PHOTO 3



PHOTO 4



PHOTO 5



PHOTO 6

DATE OF PHOTOGRAPHS: 19TH JULY 2023

### **EXISTING CONDITIONS**

CBM Sustainable Design

LTN: 51 York Street, PO Box 1971, Launceston TAS 7250 HBT: 1 Kyeema Place, Cambridge TAS 7170 VIC: Level 14, 390 St Kilda Road, Melbourne VIC 3004 NSW: Impact Centre, 19 Chetwynd Road, Erina NSW 2250

### FIAAI CENTRE EXPANSION

16 WEST STREET LADY BARRON TAS 7255 FLINDERS ISLAND ABORIGINAL ASSOCIATION INC.

SCALE: (A3)	

		(CT 25057	77/1)
REV	AMENDMENT	DATE	ISSUED BY:
01	DEVELOPMENT APPLICATION	23/11/2023	dstanford
02	DEVELOPMENT APPLICATION: FIAAI BUILDING EXPANSION AND CARPARK	18/03/2024	DRAWN BY: John Dingemanse,
03	DEVELOPMENT APPLICATION: CARPARK REMOVED	3/04/2024	Daniel Stanford
			APPROVED BY:

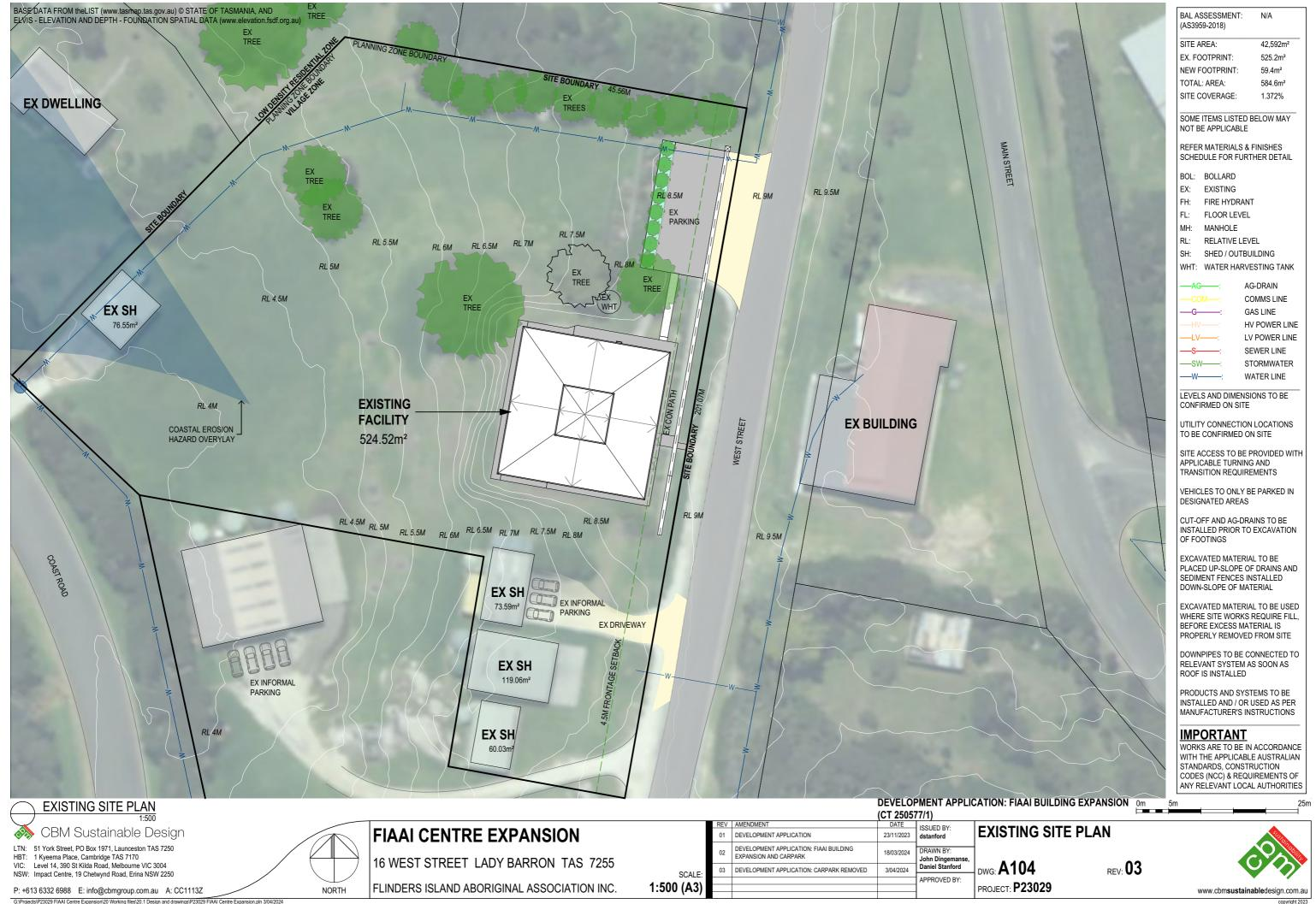
#### **EXISTING CONDITIONS**

DWG: **A103** PROJECT: **P23029** 

DEVELOPMENT APPLICATION: FIAAI BUILDING EXPANSION

**REV: 03** 

www.cbmsustainabledesign.com.au





BAL ASSESSMENT: N/A (AS3959-2018) SITE AREA: EX. FOOTPRINT: 525.2m<sup>2</sup> NEW FOOTPRINT: 59.4m<sup>2</sup> TOTAL: AREA: 584.6m² SITE COVERAGE: 1.372% SOME ITEMS LISTED BELOW MAY NOT BE APPLICABLE REFER MATERIALS & FINISHES SCHEDULE FOR FURTHER DETAIL

BOL: BOLLARD EX: EXISTING FH: FIRE HYDRANT

FL: FLOOR LEVEL MH: MANHOLE RL: RELATIVE LEVEL

SH: SHED / OUTBUILDING WHT: WATER HARVESTING TANK AG-DRAIN

COMMS LINE —G——: GAS LINE HV POWER LINE LV POWER LINE ——S——: SEWER LINE ——SW——: STORMWATER 

LEVELS AND DIMENSIONS TO BE CONFIRMED ON SITE

UTILITY CONNECTION LOCATIONS TO BE CONFIRMED ON SITE

SITE ACCESS TO BE PROVIDED WITH APPLICABLE TURNING AND TRANSITION REQUIREMENTS

VEHICLES TO ONLY BE PARKED IN DESIGNATED AREAS

CUT-OFF AND AG-DRAINS TO BE INSTALLED PRIOR TO EXCAVATION OF FOOTINGS

EXCAVATED MATERIAL TO BE PLACED UP-SLOPE OF DRAINS AND SEDIMENT FENCES INSTALLED DOWN-SLOPE OF MATERIAL

EXCAVATED MATERIAL TO BE USED WHERE SITE WORKS REQUIRE FILL, BEFORE EXCESS MATERIAL IS PROPERLY REMOVED FROM SITE

DOWNPIPES TO BE CONNECTED TO RELEVANT SYSTEM AS SOON AS ROOF IS INSTALLED

PRODUCTS AND SYSTEMS TO BE INSTALLED AND / OR USED AS PER MANUFACTURER'S INSTRUCTIONS

**IMPORTANT** 

WORKS ARE TO BE IN ACCORDANCE WITH THE APPLICABLE AUSTRALIAN STANDARDS, CONSTRUCTION CODES (NCC) & REQUIREMENTS OF ANY RELEVANT LOCAL AUTHORITIES

DEVELOPMENT APPLICATION: FIAAI BUILDING EXPANSION (CT 250577/1)

FIAAI CENTRE EXPANSION 16 WEST STREET LADY BARRON TAS 7255 FLINDERS ISLAND ABORIGINAL ASSOCIATION INC.

DEVELOPMENT APPLICATION: CARPARK ADJUSTMENTS 2 DRAWN BY: DEVELOPMENT APPLICATION: FIAAI BUILDING EXPANSION AND CARPARK

DEVELOPMENT APPLICATION: CARPARK REMOVED 3/04/2024

DEVELOPMENT APPLICATION: CARPARK REMOVED 3/04/2024 PROJECT: **P23029** 

SCALE: 1:500 (A1)

PROPOSED SITE PLAN REV: **07** 

\*UNCHANGED: THE NUMBER OF VEHICLES
ENTERING OR EXITING THE SITES
WILL NEITHER INCREASE OR
DECREASE WITH THE PROPOSED
FIAAI BUILDING UPGRADES.



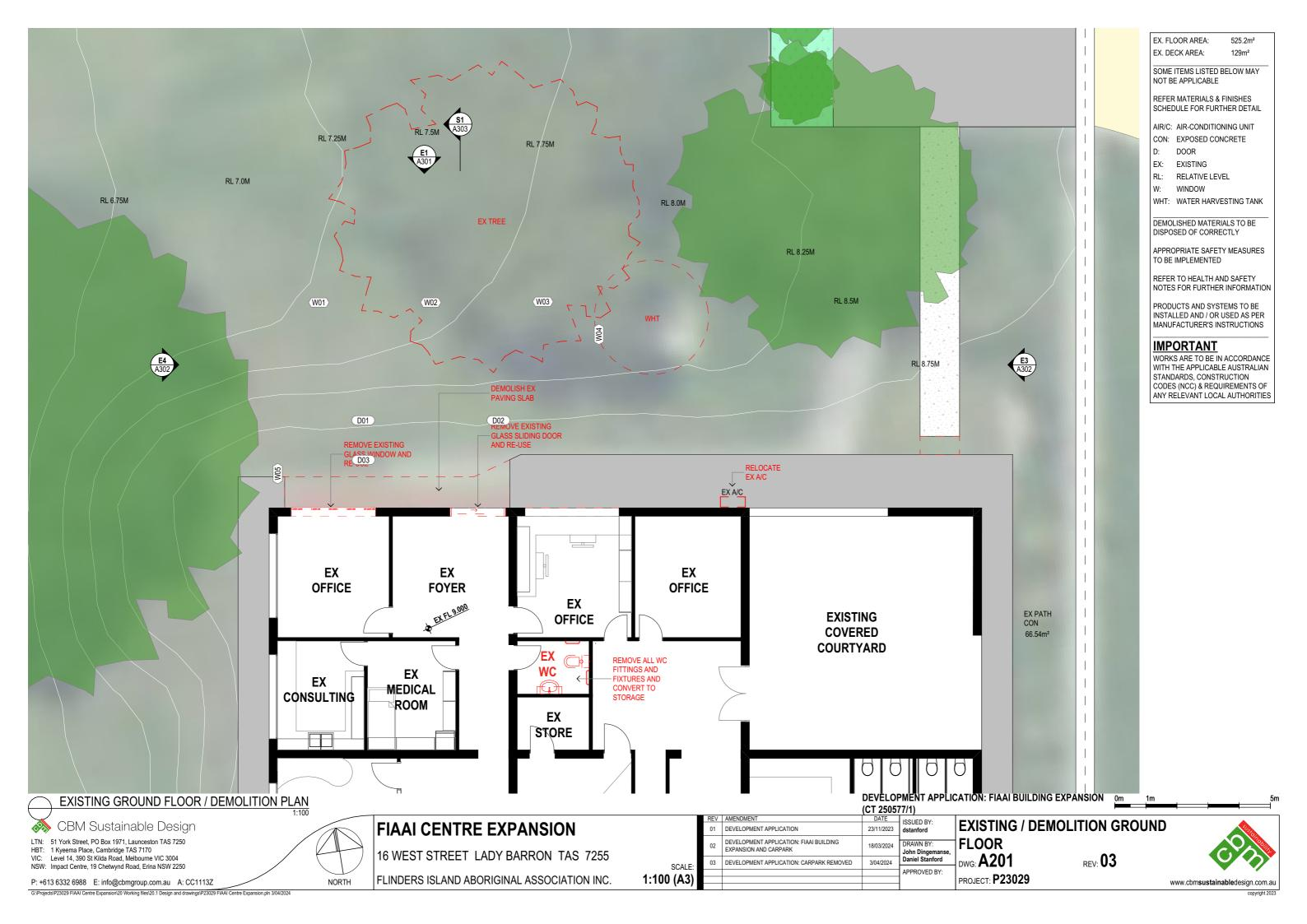
FLINDERS ISLAND ABORIGINAL ASSOCIATION INC.

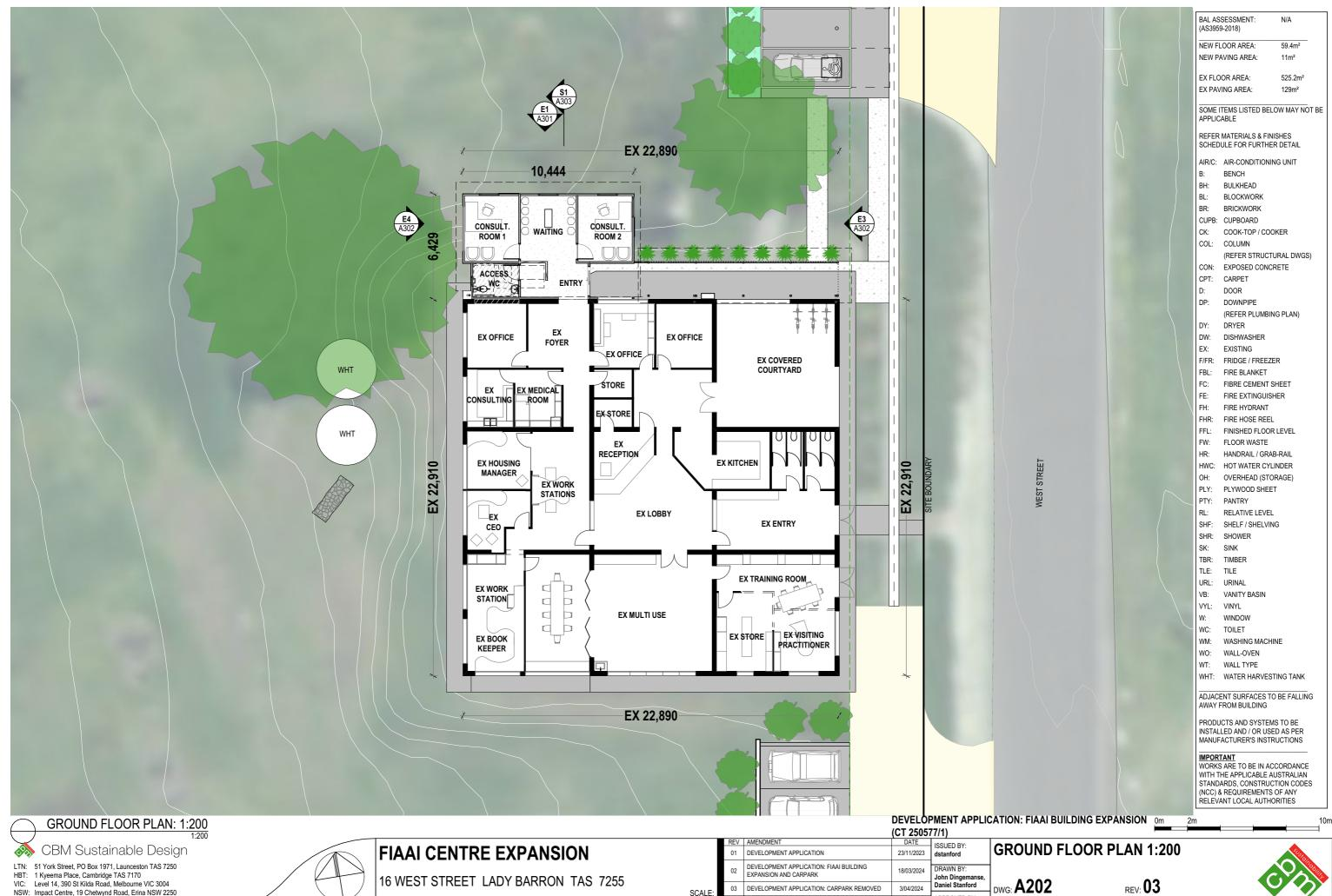
FIAAI CENTRE EXPANSION 16 WEST STREET LADY BARRON TAS 7255

REV AMENDMENT
01 DEVELOPMENT APPLICATION: CARPARK EV AMENDMENT
D1 DEVELOPMENT APPLICATION: CARPARK
D2 DEVELOPMENT APPLICATION: FIAAI BUILDING
EXPANSION AND CARPARK
D3 DEVELOPMENT APPLICATION: CARPARK REMOVED
D3 DEVELOPMENT APPLICATION: CARPARK REMOVED
D7 DEVELOPMENT APPLICATION: CARPARK REMOVED
D7 DEVELOPMENT APPLICATION: CARPARK REMOVED
D8 DEVELOPMENT APPLICATION: CARPARK REMO SCALE: 1:500 (A1) PROJECT: **P23029** 

PROPOSED SITE PLAN: EXISTING CROSSINGS

DEVELOPMENT APPLICATION: FIAAI BUILDING EXPANSION (CT 250577/1)





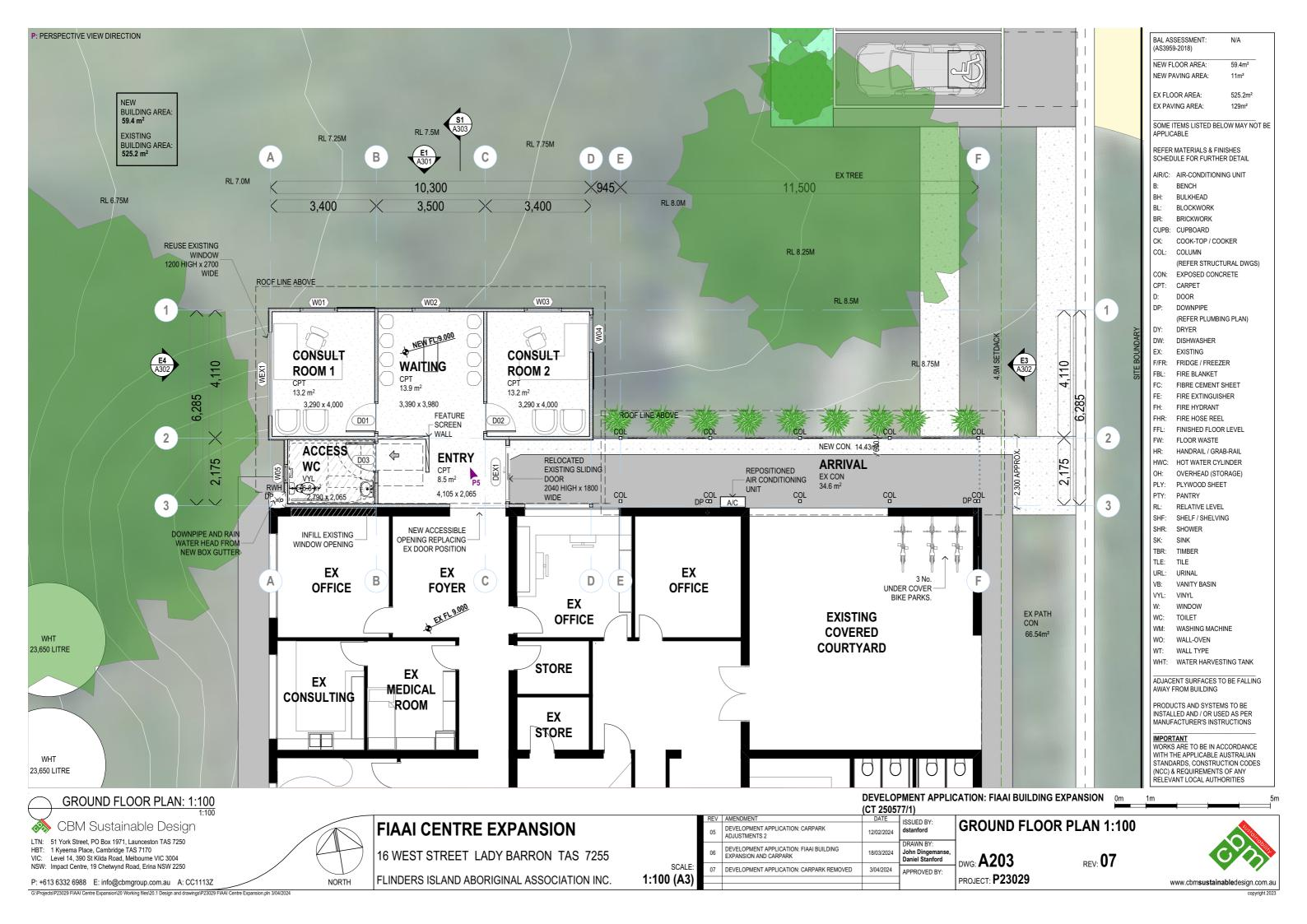
1:200 (A3)

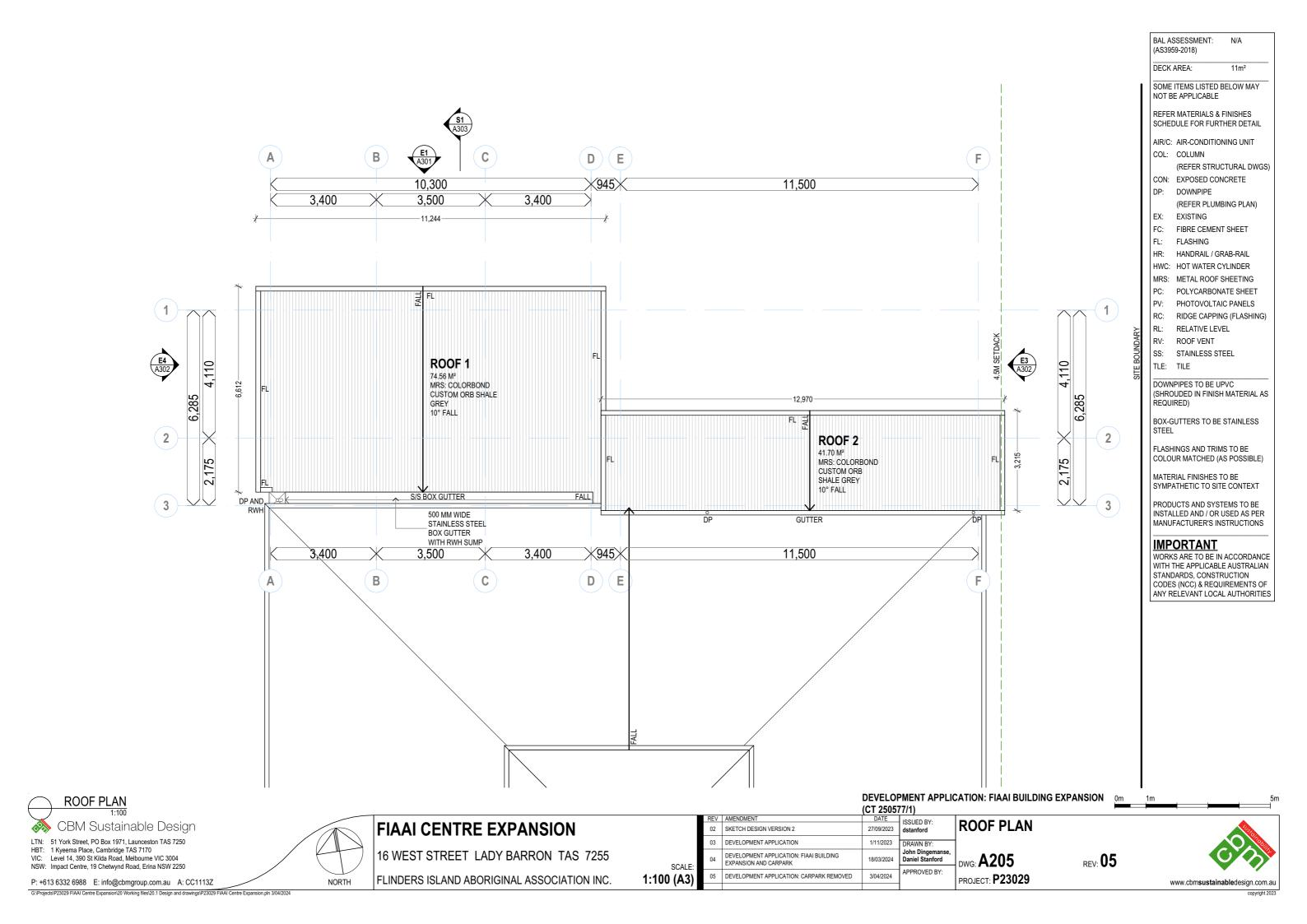
FLINDERS ISLAND ABORIGINAL ASSOCIATION INC.

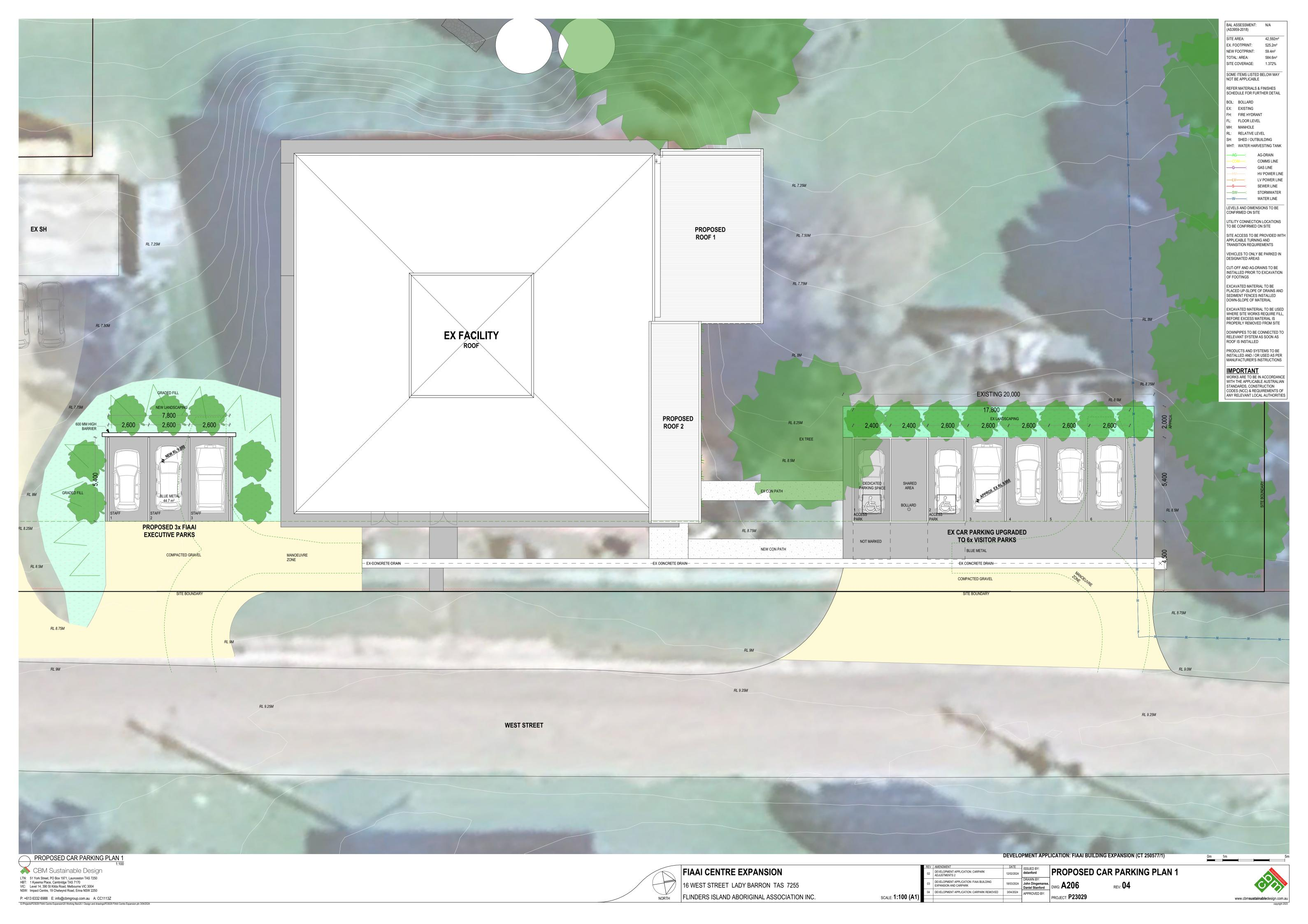
NORTH

**PROJECT: P23029** 

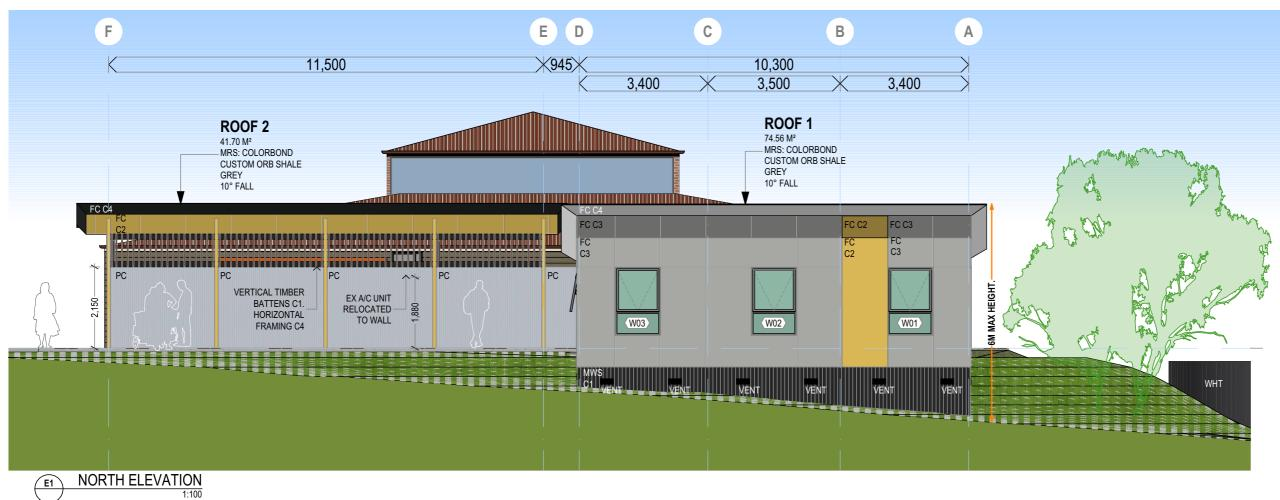
www.cbmsustainabledesign.com.au











(AS3959-2018) SOME ITEMS LISTED BELOW MAY NOT BE APPLICABLE REFER MATERIALS & FINISHES SCHEDULE FOR FURTHER DETAIL AIR/C: AIR-CONDITIONING UNIT ACP: ALUMINIUM COMP. PANEL (ALUCOBOND 'PLUS' OR 'A2' ONLY) BENCH BH: BULKHEAD BOL: BOLLARD BL: BLOCKWORK BR: BRICKWORK CUPB: CUPBOARD CL: CEILING LEVEL COL: COLUMN (REFER STRUCTURAL DWGS) CON: EXPOSED CONCRETE DOOR DP: DOWNPIPE (REFER PLUMBING PLAN) FX. EXISTING FC: FIBRE CEMENT SHEET FL: FLOOR LEVEL FIRE RESISTANT P'BOARD HR: HANDRAIL / GRAB-RAIL HWC: HOT WATER CYLINDER MRS: METAL ROOF SHEETING MWS: METAL WALL SHEETING NGL: NATURAL GROUND LINE OVERHEAD (STORAGE) PLASTERBOARD POLYCARBONATE SHEET PC. PLY: PLYWOOD SHEET PV: PHOTOVOLTAIC PANELS RELATIVE LEVEL SHF: SHELF / SHELVING SH: SHED / OUTBUILDING SS: STAINLESS STEEL TBR: TIMBER TLE: TILE VYL: VINYL w. WINDOW WDH: WOOD-HEATER / FIRE WPB: WATER RESISTANT P'BOARD WHT: WATER HARVESTING TANK ADJACENT SURFACES TO BE FALLING AWAY FROM BUILDING FLASHINGS AND TRIMS TO BE COLOUR MATCHED (AS POSSIBLE) MATERIAL FINISHES TO BE SYMPATHETIC TO SITE CONTEXT PRODUCTS AND SYSTEMS TO BE INSTALLED AND / OR USED AS PER MANUFACTURER'S INSTRUCTIONS **IMPORTANT** WORKS ARE TO BE IN ACCORDANCE

BAL ASSESSMENT:

DEVELOPMENT APPLICATION: FIAAI BUILDING EXPANSION (CT 250577/1)

0m 1m 5

WITH THE APPLICABLE AUSTRALIAN STANDARDS, CONSTRUCTION CODES (NCC) & REQUIREMENTS OF ANY RELEVANT LOCAL AUTHORITIES



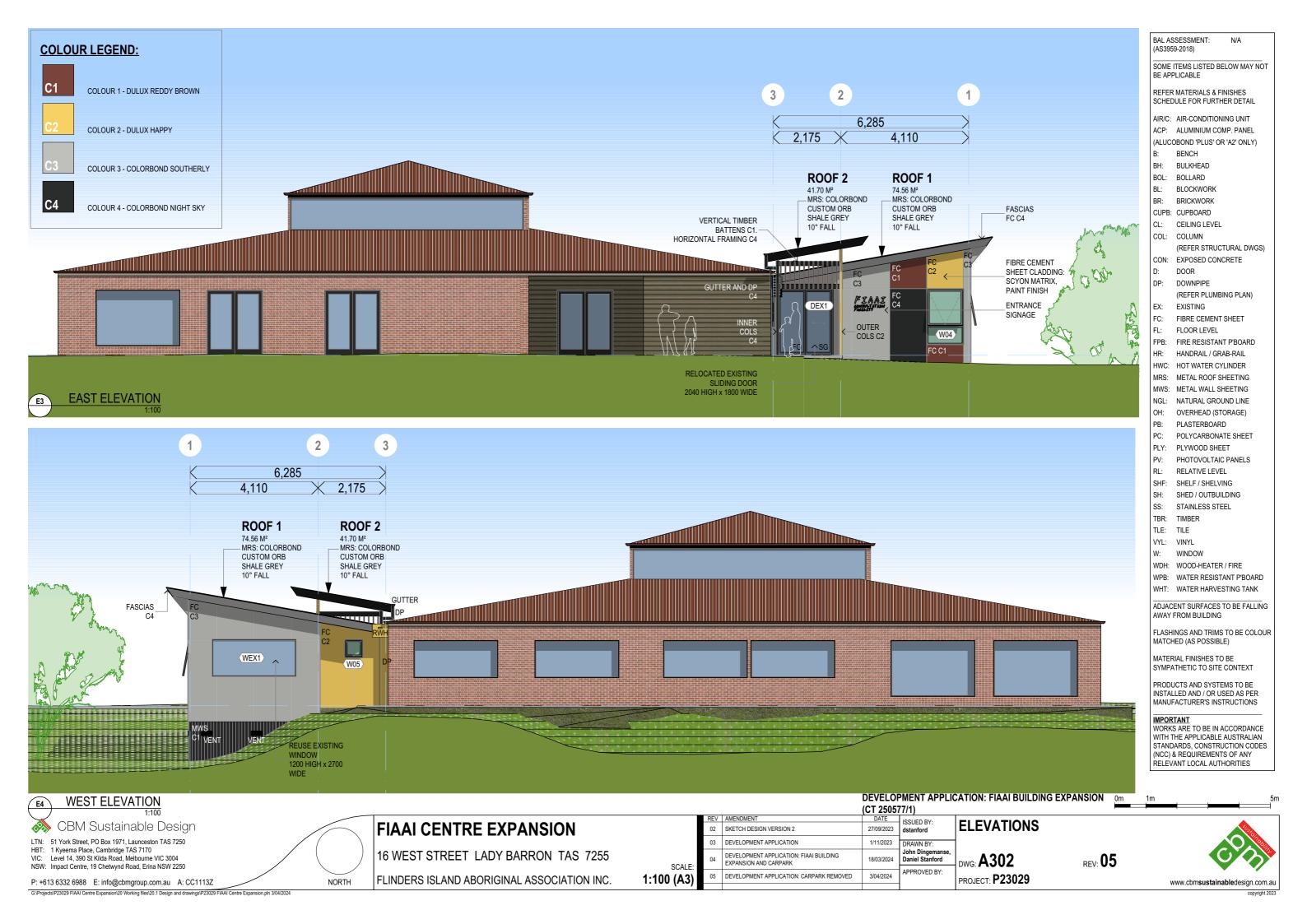
FIAAI CENTRE EXPANSION

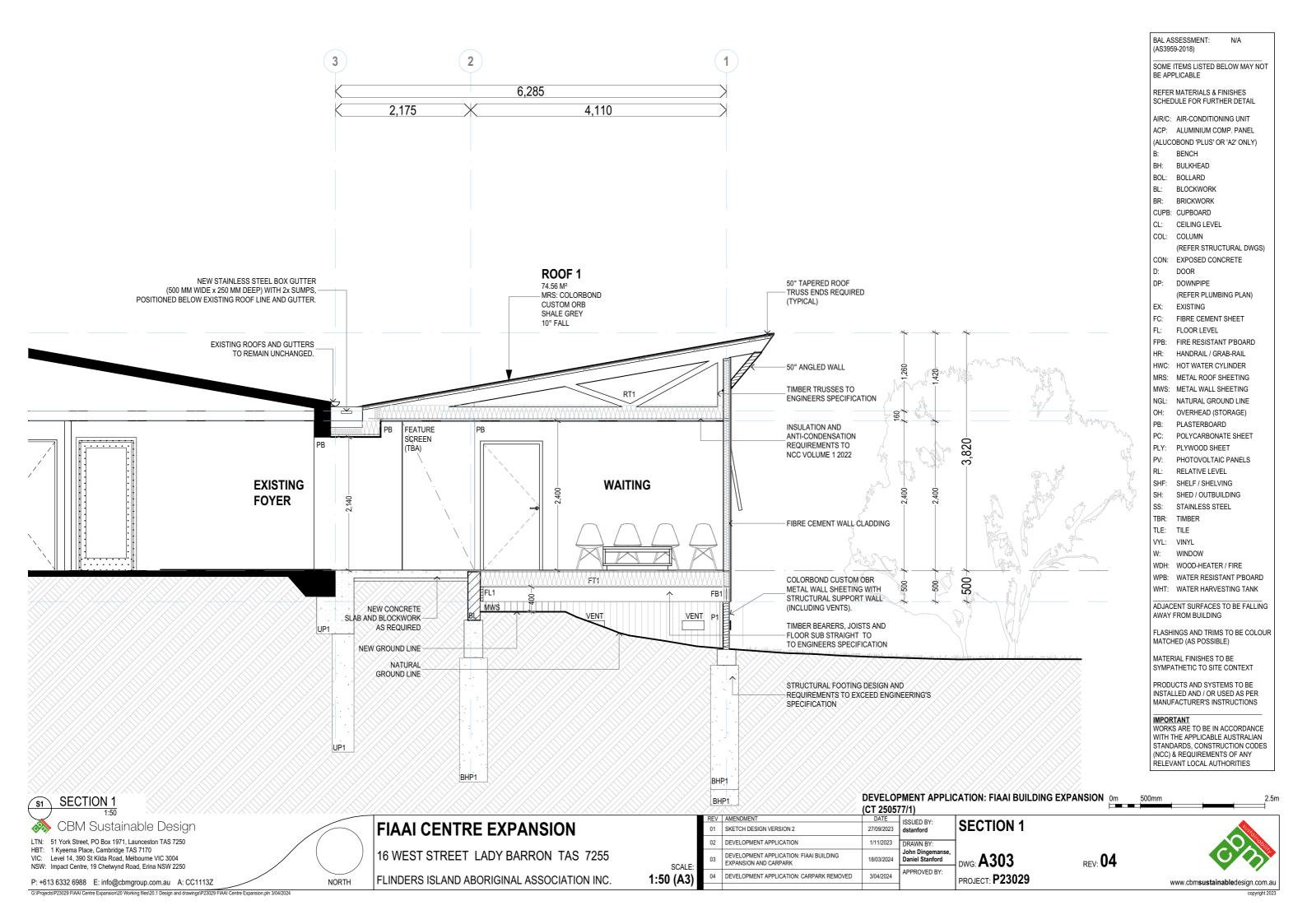
16 WEST STREET LADY BARRON TAS 7255 FLINDERS ISLAND ABORIGINAL ASSOCIATION INC.

ELEVATIONS

DWG: **A301**PROJECT: **P23029** 









LTN: 51 York Street, PO Box 1971, Launceston TAS 7250 HBT: 1 Kyeema Place, Cambridge TAS 7170 VIC: Level 14, 390 St Kilda Road, Melbourne VIC 3004 NSW: Impact Centre, 19 Chetwynd Road, Erina NSW 2250

CBM Sustainable Design

FIAAI CENTRE EXPANSION

NORTH

16 WEST STREET LADY BARRON TAS 7255 FLINDERS ISLAND ABORIGINAL ASSOCIATION INC.

SCALE: (A3)

(CT 250577/1)

DATE
27/09/2023
ISSUED BY:
dstanford 02 SKETCH DESIGN VERSION 2 DEVELOPMENT APPLICATION 1/11/2023 DRAWN BY: John Dingemanse Daniel Stanford DEVELOPMENT APPLICATION: FIAAI BUILDING EXPANSION AND CARPARK 18/03/2024 DEVELOPMENT APPLICATION: CARPARK REMOVED 3/04/2024

PERSPECTIVE VIEW

DWG: **A701** PROJECT: **P23029** 





CBM Sustainable Design

LTN: 51 York Street, PO Box 1971, Launceston TAS 7250

HBT: 1 Kyeema Place, Cambridge TAS 7170

VIC: Level 14, 390 St Kilda Road, Melbourne VIC 3004

NSW: Impact Centre, 19 Chetwynd Road, Erina NSW 2250

FIAAI CENTRE EXPANSION

NORTH

16 WEST STREET LADY BARRON TAS 7255 FLINDERS ISLAND ABORIGINAL ASSOCIATION INC.

SCALE: (A3)

#### 

PERSPECTIVE VIEW

DWG: **A702**PROJECT: **P23029** 

REV: **05** 



P: +613 6332 6988 E: info@cbmgroup.com.au A: CC1113Z

G:ProjectsIP23029 FIAAI Centre Expansion/20 Working files/20.1 Design and drawings/P23029 FIAAI Centre Expansion.pin 3/04/2024



LTN: 51 York Street, PO Box 1971, Launceston TAS 7250
HBT: 1 Kyeema Place, Cambridge TAS 7170
VIC: Level 14, 390 St Kilda Road, Melbourne VIC 3004
NSW: Impact Centre, 19 Chetwynd Road, Erina NSW 2250
P: +613 6332 6988 E: info@cbmgroup.com.au A: CC1113Z

CBM Sustainable Design

FIAAI CENTRE EXPANSION

NORTH

16 WEST STREET LADY BARRON TAS 7255 FLINDERS ISLAND ABORIGINAL ASSOCIATION INC.

SCALE: (A3)

 REV
 AMENDMENT
 DATE data

 02
 SKETCH DESIGN VERSION 2
 27/09/2023

 03
 DEVELOPMENT APPLICATION
 1/11/2023

 04
 DEVELOPMENT APPLICATION: FIAAI BUILDING EXPANSION AND CARPARK
 18/03/2024

 05
 DEVELOPMENT APPLICATION: CARPARK REMOVED
 3/04/2024

PERSPECTIVE VIEW

DWG: **A703**PROJECT: **P23029** 





CBM Sustainable Design LTN: 51 York Street, PO Box 1971, Launceston TAS 7250 HBT: 1 Kyeema Place, Cambridge TAS 7170 VIC: Level 14, 390 St Kilda Road, Melbourne VIC 3004 NSW: Impact Centre, 19 Chetwynd Road, Erina NSW 2250

FIAAI CENTRE EXPANSION

NORTH

16 WEST STREET LADY BARRON TAS 7255 FLINDERS ISLAND ABORIGINAL ASSOCIATION INC. SCALE: (A3)

		(CT 25057	77/1)	
REV	AMENDMENT	DATE	ISSUED BY:	Г
02	SKETCH DESIGN VERSION 2	27/09/2023	dstanford	
03	DEVELOPMENT APPLICATION	1/11/2023	DRAWN BY:	
04	DEVELOPMENT APPLICATION: FIAAI BUILDING EXPANSION AND CARPARK	18/03/2024	John Dingemanse, Daniel Stanford	
05	DEVELOPMENT APPLICATION: CARPARK REMOVED	3/04/2024	APPROVED BY:	

PERSPECTIVE VIEW

DWG: **A704** PROJECT: **P23029** 





P: +613 6332 6988 E: info@cbmgroup.com.au A: CC1113Z

G:ProjectsIP23029 FIAAI Centre Expansion:20 Working files\20.1 Design and drawings\IP23029 FIAAI Centre Expansion.pln 3/04/2024

CBM Sustainable Design

LTN: 51 York Street, PO Box 1971, Launceston TAS 7250 HBT: 1 Kyeema Place, Cambridge TAS 7170 VIC: Level 14, 390 St Kilda Road, Melbourne VIC 3004 NSW: Impact Centre, 19 Chetwynd Road, Erina NSW 2250

NORTH

16 WEST STREET LADY BARRON TAS 7255 FLINDERS ISLAND ABORIGINAL ASSOCIATION INC.

SCALE: (A3)

| CT 250577/1 | ISSUED BY: dstanford dstanford

#### PERSPECTIVE VIEW

DWG: **A705**PROJECT: **P23029** 





# 

LTN: 51 York Street, PO Box 1971, Launceston TAS 7250 HBT: 1 Kyeema Place, Cambridge TAS 7170 VIC: Level 14, 390 St Kilda Road, Melbourne VIC 3004 NSW: Impact Centre, 19 Chetwynd Road, Erina NSW 2250

#### FIAAI CENTRE EXPANSION

NORTH

16 WEST STREET LADY BARRON TAS 7255 FLINDERS ISLAND ABORIGINAL ASSOCIATION INC.

SCALE: 1:200 (A3)

#### (CT 250577/1) DATE ISSUED BY: DEVELOPMENT APPLICATION: CARPARK ADJUSTMENTS 2 DRAWN BY: DEVELOPMENT APPLICATION: CARPARK 14/03/2024 John Dingemanse Daniel Stanford DEVELOPMENT APPLICATION: FIAAI BUILDING EXPANSION AND CARPARK 18/03/2024 04 DEVELOPMENT APPLICATION: CARPARK REMOVED 3/04/2024

# CAR PARKING PERSPECTIVE 1

DWG: **A706** PROJECT: **P23029** 

DEVELOPMENT APPLICATION: FIAAI BUILDING EXPANSION



#### **FIAAI CENTRE EXPANSION**

16 WEST STREET LADY BARRON TAS 7255

CBM Sustainable Design

LTN: 51 York Street, PO Box 1971, Launceston TAS 7250
HBT: 1 Kyeema Place, Cambridge TAS 7170
VIC: Level 14, 390 St Kilda Road, Melbourne VIC 3004
NSW: Impact Centre, 19 Chetwynd Road, Erina NSW 2250

PROJECT: **P23029** P: +613 6332 6988 E: info@cbmgroup.com.au A: CC1113Z

3/04/2024

FLINDERS ISLAND ABORIGINAL ASSOCIATION INC.

### TRANSMITTAL, DRAWING INDEX

DEVELOPMENT APPLICATION: FIAAI BUILDING EXPANSION (CT 250577/1)

DWG NO.	DRAWING	REV	DATE AND TIME
A000	COVER PAGE	05	3/04/2024 11:03 AM
A101a	LOCATION PLAN 1	06	3/04/2024 11:03 AM
A103	EXISTING CONDITIONS	03	3/04/2024 11:03 AM
A104	EXISTING SITE PLAN	03	3/04/2024 11:03 AM
A105	PROPOSED SITE PLAN	07	3/04/2024 11:03 AM
A106	PROPOSED SITE PLAN: EXISTING CROSSINGS	03	3/04/2024 11:03 AM
A201	EXISTING / DEMOLITION GROUND FLOOR	03	3/04/2024 11:03 AM
A202	GROUND FLOOR PLAN 1:200	03	3/04/2024 11:03 AM
A203	GROUND FLOOR PLAN 1:100	07	3/04/2024 11:03 AM
A205	ROOF PLAN	05	3/04/2024 11:03 AM
A206	PROPOSED CAR PARKING PLAN 1	04	3/04/2024 11:03 AM
A301	ELEVATIONS	05	3/04/2024 11:03 AM
A302	ELEVATIONS	05	3/04/2024 11:03 AM
A303	SECTION 1	04	3/04/2024 11:03 AM
A701	PERSPECTIVE VIEW	05	3/04/2024 11:03 AM
A702	PERSPECTIVE VIEW	05	3/04/2024 11:03 AM
A703	PERSPECTIVE VIEW	05	3/04/2024 11:03 AM
A704	PERSPECTIVE VIEW	05	3/04/2024 11:03 AM
A705	PERSPECTIVE VIEW	05	3/04/2024 11:03 AM
A706	CAR PARKING PERSPECTIVE 1	04	3/04/2024 11:03 AM

RECIPIENT		DATE / ISSUE FORMAT																				
	12/09/2023	27/09/2023	01/11/2023	22/11/2023	24/01/2024	12/02/2024	21/02/2024	14/03/2024	18/03/2024	03/04/2024												
CLIENT:  MAXINE ROUGHLEY CI- FLINDERS ISLAND ABORIGINAL ASSOCIATION INC.	Ε	E	Е	Е	Ε	Ε	E	-	-	Е												
BUILDING CONTRACTOR:  PATRICK HUGHES C/- B.H. APARTMENTS PTY LTD	Е	Е	Е	Е	Е	-	Е	-	-	-												
PRIVATE BUILDING CERTIFIER:	-	-	-	-	-	-	-	-	-	-												
STATUTORY AUTHORITY:	_	_	Е	E	E	E	-	Е	E	E												
FLINDERS COUNCIL  WATER AUTHORITY:	_	_	_	_	_	_	_	_	_	_												
TASWATER ACOUSTIC:	_	_	_	_	_	_	_		_	_												
- CIVIL:	-	-	-	-	-	-	-	-	-	-												
-	-	-	-	-	-	-	-	-	-	-												
ELECTRICAL:	-	-	-	-	-	-	-	-	-	-												
ENVIRONMENTAL:	-	-	-	-	-	-	-	-	-	-												
FIRE: REBECCA GREEN C/- REBECCA GREEN & ASSOCIATES	-	-	-	-	-	-	-	-	-	-												
GEOTECHNICAL: SVEN NIELSON C/- STRATA GEOSCIENCE AND	-	-	-	-	-	-	-	-	-	-												
ENVIRONMENTAL HERITAGE:	-	-	-	-	-	-	-	-	-	-												
HYDRAULIC:	-	-	-	-	-	-	-	-	-	-												
LAND SURVEYING:	-	-	-	-	_	-	-	-	-	-												
LANDSCAPING:	-	-	-	-	-	-	-	-	-	-												
MECHANICAL:	-	-	-	-	-	-	-	-	-	-												
QUANTITY SURVEYING:	-	-	-	-	-	-	-	-	-	-												
STRUCTURAL: LIAM DINGEMANSE	Е	Е	Е	Е	Е	-	-	-	-	-												
C/- EXCEED ENGINEERING -	-	-	-	-	-	-	-	-	-	-												
<u>-</u>		_	_	_	_	_	_	_	_	_												

FORMATS:	D	BIMX / DWG / DXF	Е	ELECTRONIC (PDF)	н	PAPER HARDCOPY

ADDITIONAL ASSOCIATED DOCUMENTS	FORMAT	ISSUED
CERTIFICATE OF TITLE	E	✓
SOIL TEST / SITE ASSESSMENT	E	✓
•	-	-
•	-	-
	-	-
	-	-
	-	-
	-	-
	-	-
-	-	-
	-	-
•	-	-